

India Meteorological Department (Ministry of Earth Sciences)

BULLETIN NUMBER: 07 (AS/02/2021)

TIME OF ISSUE:1200 HOURS IST DATED: 01.10.20212

FROM: INDIA METEOROLOGICAL DEPARTMENT (FAX NO. 24643965/24699216/24623220)

TO: CONTROL ROOM, NDM, MINISTRY OF HOME AFFAIRS (FAX.NO. 23093750)

CONTROL ROOM NDMA (FAX.NO. 26701729)

CABINET SECRETARIAT (FAX.NO.23012284, 23018638)

PS TO HON'BLE MINISTER FOR S & T AND EARTH SCIENCES (FAX NO.23316745)

SECRETARY, MOES, (FAX NO. 24629777)

H.Q. (INTEGRATED DEFENCE STAFF AND CDS) (FAX NO. 23005137/23005147)

DIRECTOR GENERAL, DOORDARSHAN (23385843)

DIRECTOR GENERAL, AIR (23421105, 23421219)

PIB MOES (FAX NO. 23389042)

UNI (FAX NO. 23355841)

D.G. NATIONAL DISASTER RESPONSE FORCE (NDRF) (FAX NO. 26105912, 2436 3260)

DIRECTOR, PUNCTUALITY, INDIAN RAILWAYS (FAX NO. 23388503)

CHIEF SECRETARY, MAHARASHTRA (FAX NO 022-22028594)

CHIEF SECRETARY, GUJARAT (FAX NO 079-23250305)

CHIEF SECRETARY, DAMAN, DIU, DADRA & NAGAR HAVELI (FAX NO 0260-2230775)

CHIEF SECRETARY, GOA (FAX NO 0832-2415201)

CHIEF SECRETARY, KARNATAKA (FAX NO 080-22258913)

CHIEF SECRETARY, KERALA (FAX NO 0471-2327176)

ADMINISTRATOR, LAKSHADWEEP (FAX NO 0260-2230775)

Sub: Cyclonic Storm 'Shaheen' over central parts of north Arabian Sea

The **Cyclonic Storm** 'Shaheen' over northeast Arabian Sea and neighbourhood moved west-northwestwards with a speed of about 20 kmph, during past 6 hours and lay centred at 0830 hrs IST of today, the 01st October, 2021 over central parts of north Arabian Sea, near latitude 23.2°N and longitude 64.9°E, about 440 km west-northwest of Devbhoomi Dwarka (Gujarat), 490 km east-southeast of Chabahar Port (Iran) and 660 km east-southeast of Muscat (Oman).

It is very likely to further intensify into a Severe Cyclonic Storm during the next 12 hours and move west-northwestwards skirting Makran coast during next 36 hours. Thereafter it is likely to re-curve west-southwestwards5 move towards Oman coast across Gulf of Oman and weaken gradually.

The system is moving away from the Indian coast.

Forecast track and intensity are given in the following table:

| Date/Time(IST) | Position | Maximum sustained surface | Category of cyclonic |
|----------------|---|---------------------------|-----------------------|
| | (Lat. ⁰ N/ long. ⁰ E) | wind speed (Kmph) | disturbance |
| 01.10.21/0830 | 23.2/64.9 | 75-85 gusting to 95 | Cyclonic Storm |
| 01.10.21/1130 | 23.3/64.3 | 80-90 gusting to 100 | Cyclonic Storm |
| 01.10.21/1730 | 23.4/63.7 | 85-95 gusting to 105 | Severe Cyclonic Storm |
| 01.10.21/2330 | 23.6/63.0 | 95-105 gusting to 115 | Severe Cyclonic Storm |
| 02.10.21/0530 | 23.8/62.3 | 100-110 gusting to 120 | Severe Cyclonic Storm |
| 02.10.21/1730 | 24.1/61.0 | 100-110 gusting to 120 | Severe Cyclonic Storm |
| 03.10.21/0530 | 24.3/59.5 | 90-100 gusting to 110 | Severe Cyclonic Storm |
| 03.10.21/1730 | 24.2/57.9 | 80-90 gusting to 100 | Cyclonic Storm |
| 04.10.21/0530 | 23.8/56.5 | 70-80 gusting to 90 | Cyclonic Storm |

Warnings:

(i) Wind warning

- Gale wind speed reaching 75-85 kmph gusting to 95 kmph likely to prevail over northeast & adjoining northwest Arabian Sea during next 6 hours. It would gradually increase becoming 85-95 Kmph gusting to 105 Kmph over northwest and adjoining northeast Arabian Sea and adjoining Pakistan-Makran coasts from today evening and become 100-110 Kmph gusting to 120 Kmph from tomorrow morning. It will gradually reduce becoming 80-90 Kmph gusting to 100 Kmph over northwest Arabian Sea and adjoining Gulf of Oman from 3rd October morning and further reduce thereafter.
- Squally wind speed reaching 40-50 Kmph gusting to 60 Kmph likely to prevail along & off north Gujarat coast during next 12 hours.

(ii) Sea condition

- Sea condition will be high over northeast & adjoining northwest Arabian Sea during next 12 hours. It would become high to very high over north Arabian Sea & along and off Pakistan-Makran Coasts from the evening of today till morning of 03rd October. It would improve gradually becoming high over northwest Arabian Sea & adjoining Gulf of Oman from 3rd October evening.
- Sea condition will be rough to very rough along & off north Gujarat coast during next 12 hours.

(iii) Fishermen Warning

- Fishermen are advised not to venture into north & adjoining central Arabian Sea, along & off Pakistan-Makran coasts and Gulf of Oman till 4th October morning.
- Fishermen are also advised not to venture into northeast Arabian Sea along & off north Gujarat coast during next 12 hours.

(iv) EXPECTED IMPACT & ACTION SUGGESTED

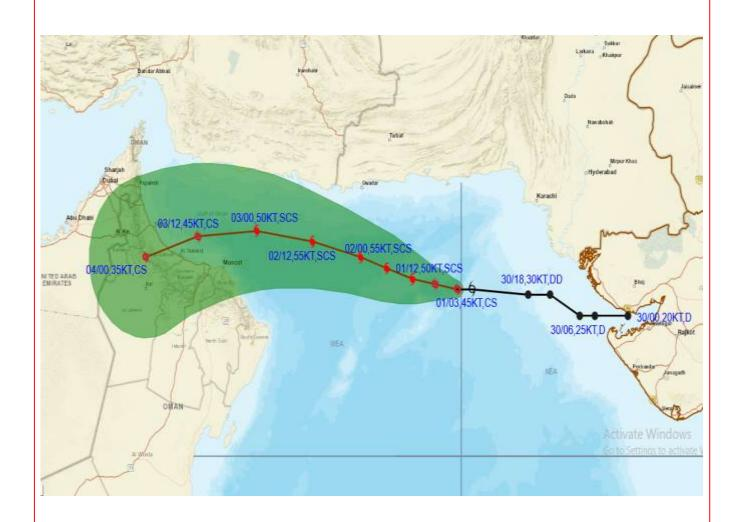
- As the system is moving away from the Indian coast, no further impact is likely over the Indian Mainland.
- However, Fishermen as well as Mariners are advised to avoid the Sea areas specified above.

The next bulletin will be issued at 1430 hrs IST of 1st October, 2021.

(Sunitha Devi. S) Scientist-F, RSMC, New Delhi



OBSERVED AND FORECAST TRACK ALONGWITH CONE OF UNCERTAINTY OF CYCLONIC STORM "SHAHEEN" OVER NORTHEAST ARABIAN SEA BASED ON 0300 UTC OF 1ST OCTOBER, 2021



DATE/TIME IN UTC IST=UTC + 0530

L: LOW PRESSURE AREA

WML: WELL MARKED LOW PRESSURE AREA


D: DEPRESSION (17-27 KT)

DD: DEEP DEPRESSION (28-33 KT) CS: CYCLONIC STORM (34-47 KT)

SCS: SEVERE CYCLONIC STORM (48-63KT)

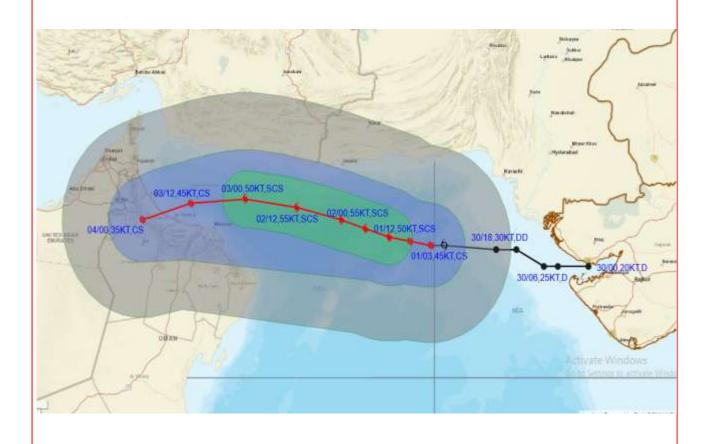
VSCS: VERY SEVERE CYCLONIC STORM (64-89 KT) ESCS: EXTREMELY SEVERE CYCLONIC STORM (90-119 KT)

SuCS: SUPER CYCLONIC STORM (2 120 KT)





OBSERVED AND FORECAST TRACK ALONGWITH QUADRANT WIND DISTRIBUTION OF CYCLONIC STORM "SHAHEEN" OVER NORTHEAST ARABIAN SEA BASED ON 0300 UTC OF 1ST OCTOBER, 2021





| IMPACT OVER THE SEA | | | | |
|---------------------|------------------------|--|--|--|
| MSW (knot/kmph) | Impact | Action | | |
| 28-33 (52-61) | Very rough seas | Total suspension of fishing operations | | |
| 34-49 (62-91) | High to very high seas | Total suspension of fishing operations | | |
| 50-63 (92-117) | Very high seas | Total suspension of fishing operations | | |
| ≥ 64 (≥118) | Phenomenal | Total suspension of fishing operations | | |



